## Spatial Variability in Anthropogenic Sources of Mercury Contamination in Sediments of Urbanized Marshes in The Meadowlands, NJ ITCFR. Dayann Vindas <sup>1</sup>, Kathleen Vasconcelos<sup>1</sup>, Dr. Lee Slater <sup>1</sup>, Florencia Fahnestock <sup>2</sup> <sup>1</sup>Department of Earth and Environmental Sciences, Rutgers University- Newark NJ <sup>2</sup>Department of Earth Science, University of New Hampshire, Durham NH

### Introduction

- Anderson Creek and Berry's Creek are located in Hackensack River Meadowlands in Bergen County, NJ.
- Surrounding industrial waste, sewage discharge and urban run off have left sediments in the tidal marshes contaminated with Mercury.
- Our objective is to try to understand the spatial variability and relationships between the two marshes.



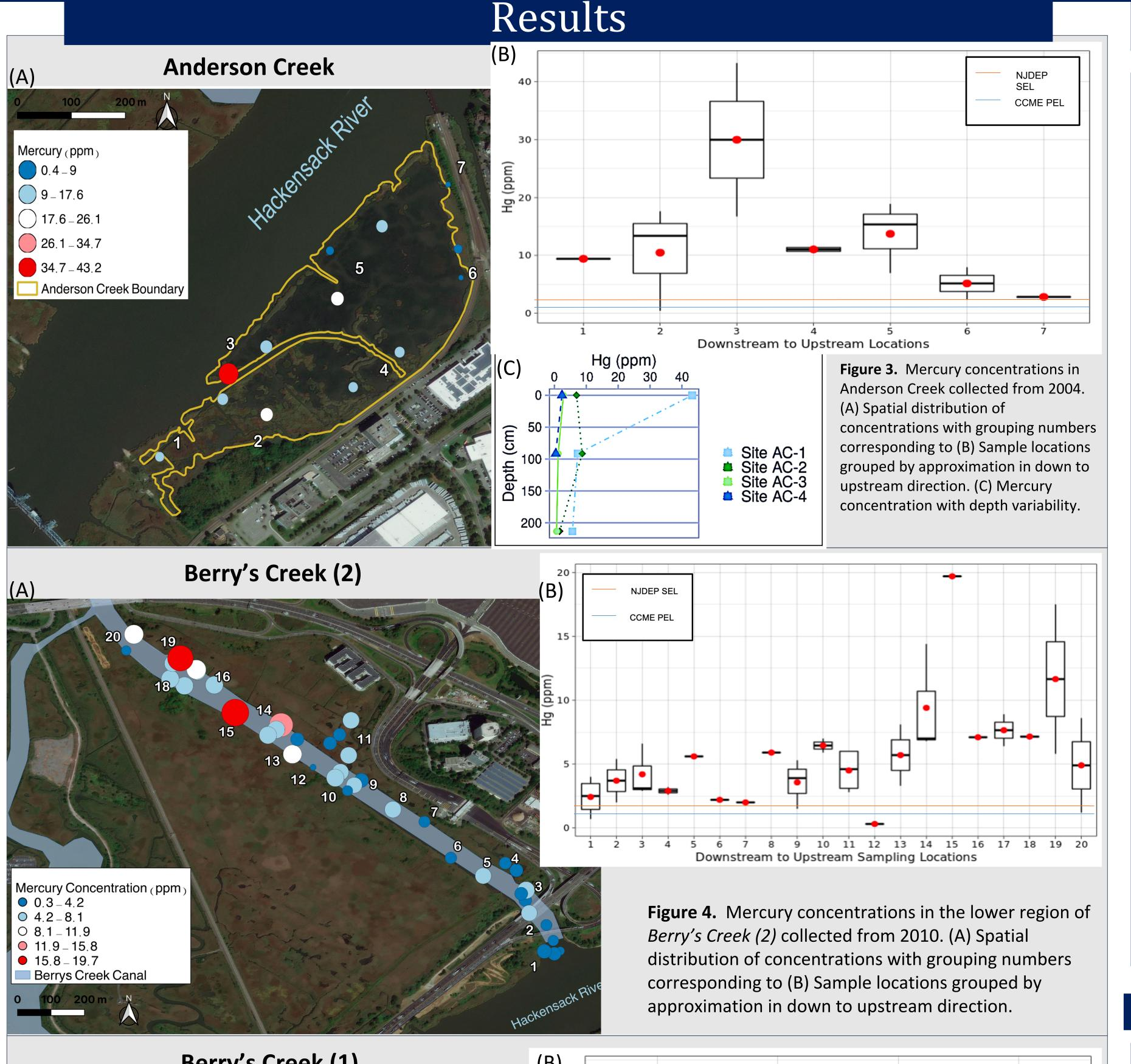
Figure 1. Map and locations of Berry's Creek two sampling sites and Anderson Creek sampling site

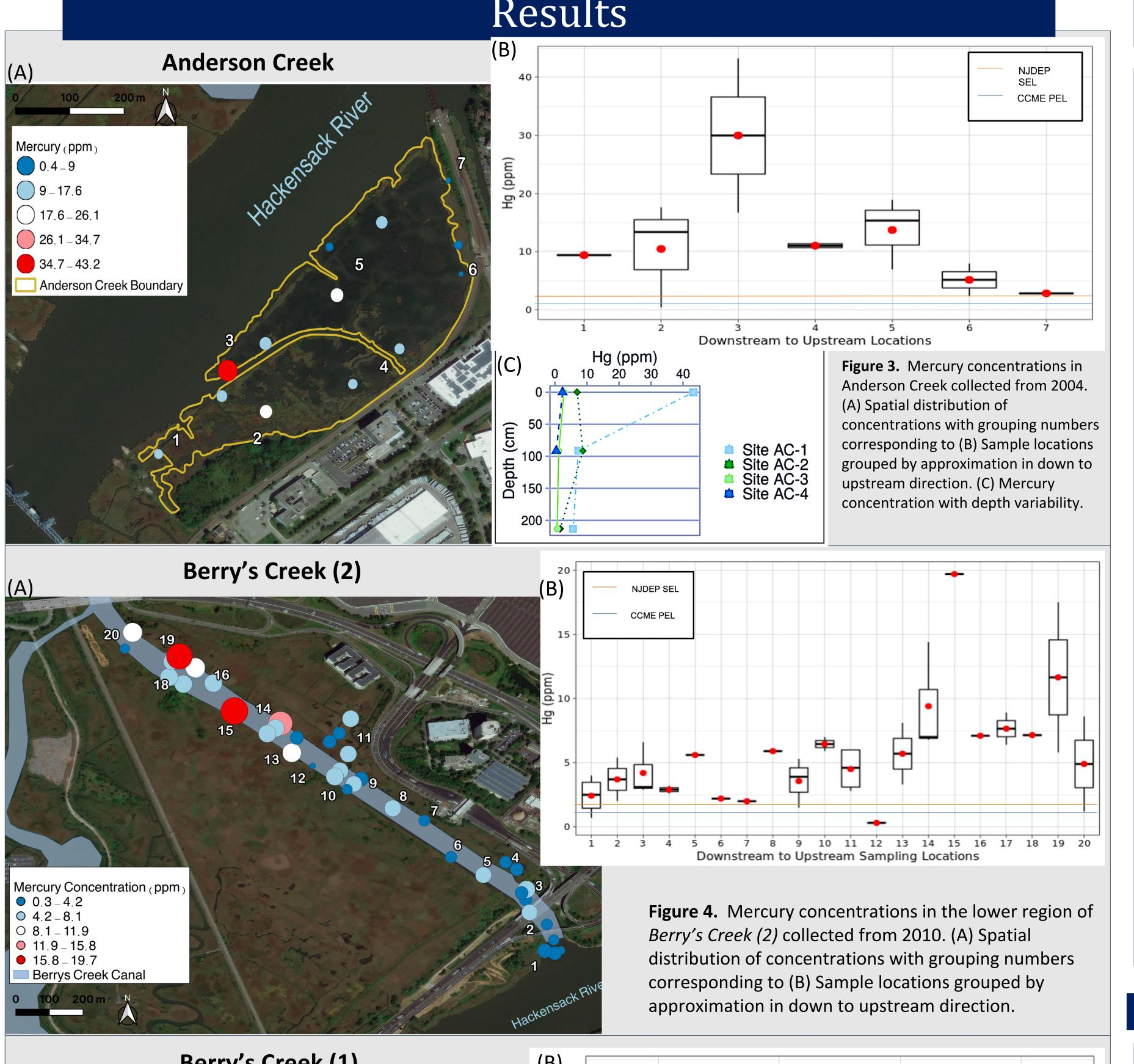


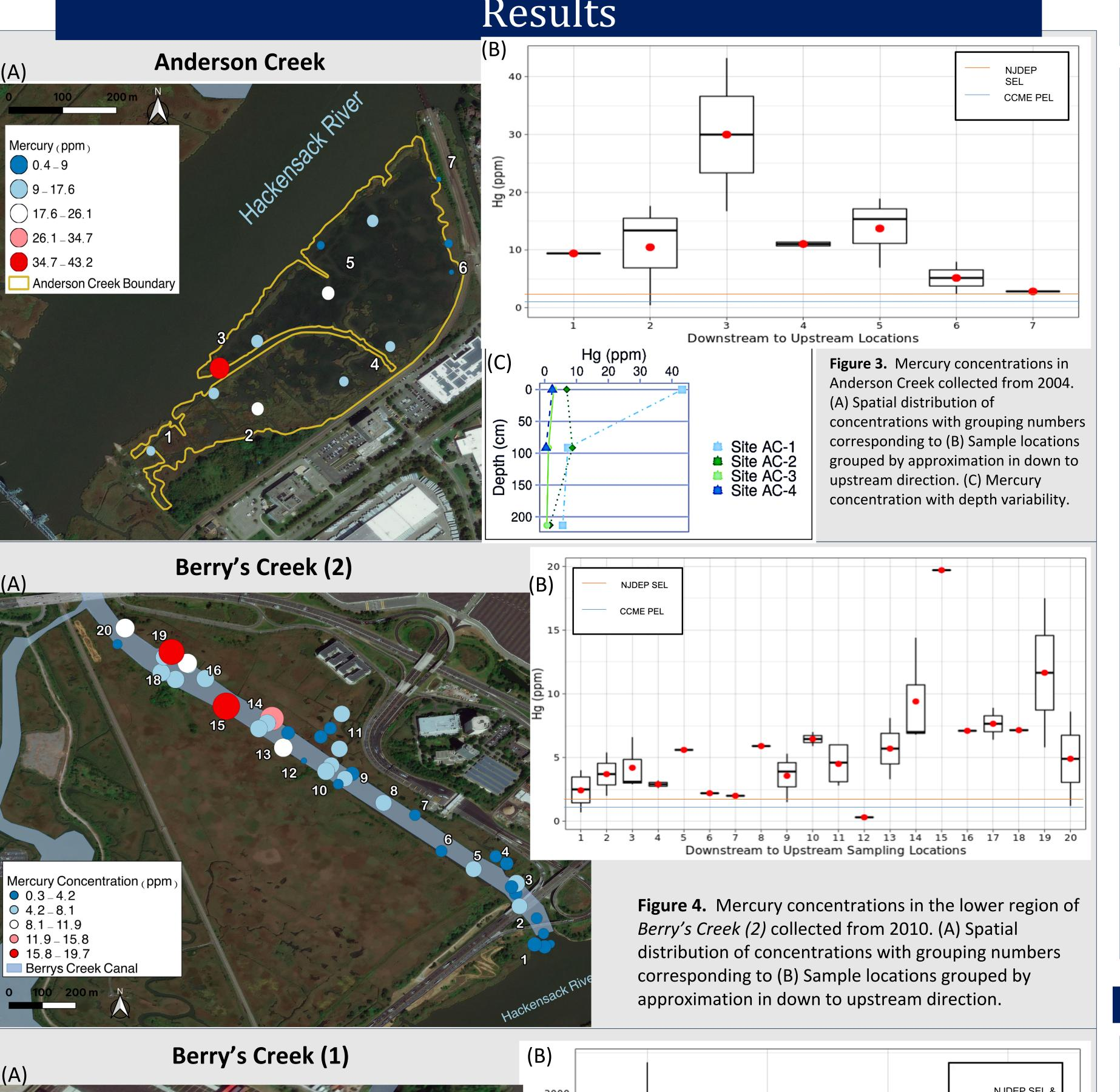
Figure 2. Image of Anderson Creek Marsh

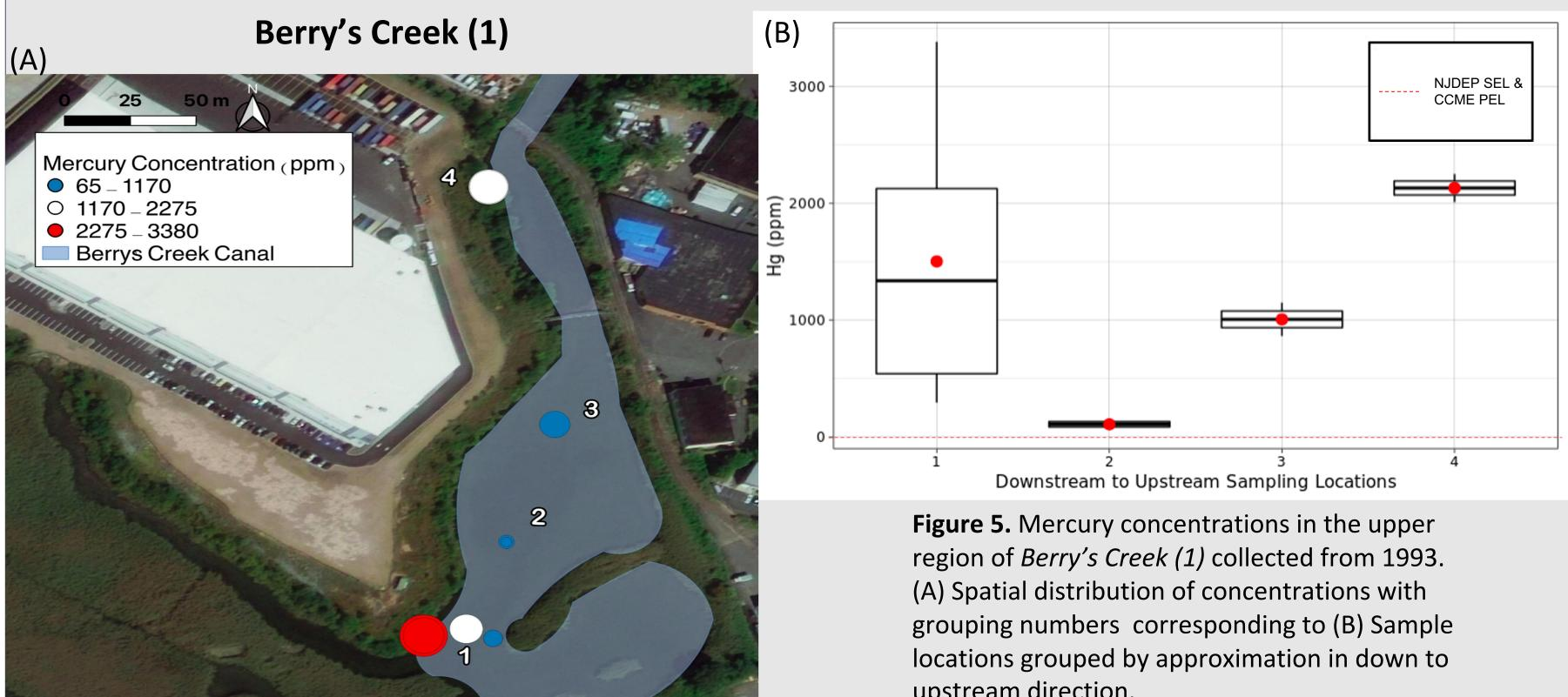
# Methods

- Sampling site locations and mercury concentrations in sediment data was conducted by TAMS et all for MERI: Sediment Chemistry Data Portal.
- Data was filtered to focus on concentrations of sediments at shallow depths of 0 cm - 91.44 cm in order to compare across the three sampling sites.
- Data was processed in QGIS to understand the spread of mercury contamination and relative hotspots.
- Mercury concentrations were plotted with RStudio by grouping locations in approximate vicinity of stream flow direction.
- Sample concentrations were quantified based on NJDEP Ecological Screening Criteria and CCME.









upstream direction.





### Discussion

Table 1. Interim sediment quality guidelines (ISQGs) and probable effect levels (PELs) for mercury (mg·kg<sup>4</sup> dw).

	Freshwater	Marine/est
ISQG	0.17	0.13
PEL	0.486	0.70

#### Table 2. NJDEP: Ecological Screening Criteria

	Sediment (ppm)	
	Fresh Water Criteri	
	Lowest Effects	Sever
Toxic Substance	Level (LEL) <sup>1</sup>	Leve
Mercury	0.2 0.1748	

- Mercury concentrations are mostly found in surface sediments. The concentrations generally decrease with depth in samples.
- There is a decrease in the distribution of mercury concentrations as we move downstream from Berry's Creek (1) to Berry's Creek (2) and with some variability in Anderson Creek.
- The highest concentrations within each site are found along the waterway edge.

#### Acknowledgements

CLOSES-GAP 2020 research program was funded by National Science Foundation (NSF-1801420).

Thank you to the entire CLOSES-GAP 2020 team: Ruth Varner, Julie Bryce, Thomas Lippman, Maurice Crawford, and Gulnihal Ozbay. Thank you to Emma Burkett and Clarice Perryman for the QGIS and R workshops. Thank you to Francisco Artigas from the Meadowlands **Environmental Research Institute.** 

#### References

Canadian Council of Ministers of the Environment. 1999. Canadian sediment quality guidelines for the protection of aquatic life: Mercury. In: Canadian environmental quality guidelines, 1999, Canadian Council of Ministers of the Environment, Winnipeg.

New Jersey Department of Environmental Protection. 2009. NJDEP Ecological Screening Criteria. https://www.nj.gov/dep/srp/guidance/ecoscreening/esc\_table.pdf New Jersey Meadowlands. 1998-2021. MERI: Sediment Chemistry Data Portal. http://apps.njmeadowlands.gov/chemistry/sediment/query

TAMS Consultants, Inc. & Environmental Concern, Inc. Anderson Marsh Wetlands Management Study: Hackensack Meadowlands Development Commission Island Residential -1 Southern Tract Project. Hartz Mountain Industries, Inc. 1985.

https://meri.njmeadowlands.gov/mesic/sites/candidate-restoration-sites/anderson-creekmarsh-2/

